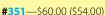
Ultimate

Appalachian Trail Store®

AT THE INTERSECTION OF ASPIRATION AND INSPIRATION

ATC Fleece Jacket. A midweight ringspun fleece jacket *made in Philadel-phia*—in charcoal, with the A.T. diamond on the left chest. Unisex sizes medium to XX.





Mixed-Images Coasters. These 4-inch-square coasters are made in the United States from neoprene-like material—absorbent, dishwashersafe, and reusable. We feature the ATC logo (#854), the iconic white blaze (#855), the A.T. diamond (#856), and



the diamond's wording (**#857**). Each coaster is \$6.25 (\$5.63), and a set of all four (**#857SET**) is \$20.25 (\$18.23)

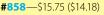
"We are the Guardians of the Appalachian Trail" Mug. This sturdy, duotone, ceramic mug is all ATC. That's what we are, and this is a way to



show your support for what we do. It holds up to 17 ounces, with a dark-green interior and handle.

#862—\$15.75 (\$14.18)

A.T. Diamond Mug. An iridescent silver, 11-ounce ceramic mug that simply states your favorite Trail. It will shine in your hands, but, because of the metallic glaze, don't warm up your coffee in the microwave!





ATC Woman's Fleece Vest. A lightweight, lightgray Port Authority fleece vest with the sunrise image from the ATC logo on the left chest. In sizes small through large.

#360—\$60.00 (\$54.00)



Pewter Monogram. New for 2018, a handcrafted A.T. monogram ornament made from the finest grade of lead-free pewter. Each piece is individually crafted by traditional methods and will not tarnish. Comes with a short, green bow and is about 3"x 2".


#842—\$9.95 (\$8.96)

ATC members' prices are in parentheses.

To order: ■ Call (888) 287-8673 ■ Visit www.atctrailstore.org

OFFICIAL GUIDE SETS & MAPS

The 11 official Appalachian Trail Guides are updated every five to ten years. Each guide, packaged in a resealable plastic bag, includes a pocket-sized book and a set of up to seven sheets of detached, water- and tear-resistant topographic maps with elevation profiles—a package that allows you to choose whether to take a book or maps or both on the Trail. The books have background information, points of interest, and road-access directions, as well as detailed Trail descriptions. The books and four- to nine-color maps assist you on both long- and short-distance hikes of the A.T. and major side trails. Descriptions include water sources and shelter and camping sites. Map sets from guides (except Maine) and some individual maps can be purchased separately; they are listed below by state. Nine quides' Trail descriptions are now unidirectional, with additional natural- and cultural-history background information for each section.



Maine

From Katahdin south to the New Hampshire line. In this set only, the unidirectional Trail descriptions appear on the back of each map. Updates enclosed.

#101—2009 book & 7 maps (1:62,500)-\$29.95 (\$26.96)



New Hampshire/Vermont

From Grafton Notch in Maine (the southernmost Maine section) through the northernmost section in Massachusetts. Text in unidirectional format. **NEW EDITION**.

#102—2018 book & 4 map sheets-\$29.95 (\$26.96)

#118—Maps only/1:63,360-\$26.95 (\$24.26)



Massachusetts/Connecticut

From the Vermont line south to the New York line. Text in unidirectional format, **NEW EDITION**.

#103—2018 book & 2 map sheets-\$29.95 (\$26.96). Maps extend into New York and Vermont.

#119 — Maps only/1:63,360 - \$24.95 (\$22.46)



New York/New Jersey

From Kent, Connecticut, south to the Delaware River. Text in unidirectional format.

#104—2011 book & 2 map sheets-\$29.95 (\$26.96)

#120—Maps only/1:63,360-\$24.95 (\$22.46)



Pennsylvania

From the Delaware River at the New Jersey line south to the Maryland line at Pen Mar. Text in unidirectional for-

#105—2013 book & 5 map sheets-\$43.00 (\$38.70)

#121—Maps for the whole state-\$40.00 (\$36.00)


#121A—Delaware Water Gap to Swatara Gap maps (covers 6 sections)/1:63,360-\$15.00 (\$13.50)

#121B—Swatara Gap to Susquehanna River maps (covers 2 sections)/1:63,360-\$8.00 (\$7.20)

#121C—Susquehanna River to Pa. 94 map (Cumberland Valley)/1:63,360-\$11.95 (\$10.76)

#121D—Pa. 94 to U.S. 30 map (Michaux)/ 1:50,000-\$11.95 (\$10.76)

#121E—U.S. 30 to Maryland line map/1:55,780-\$11.95 (\$10.76)



A Discounted Bundle of Maps

All Appalachian Trail maps (and the Maine book) at a 10% discount. #144-\$315.99 (\$284.39)



Maryland/Northern Virginia

From the Pennsylvania line to Shenandoah National Park. Text in unidirectional format.

#106—2015 book & 3 maps-\$38.95 (\$35.06)

#122—Maryland map/1:62,500-\$11.95 (\$10.76)

#123—Potomac River (Harpers Ferry, W.Va.) to Va. 7 map/1:50,000-\$11.95 (\$10.76)

#124—Va. 7 to U.S. 522 map/1:62,500-\$11.95 (\$10.76)



Shenandoah National Park


All the A.T. through the park, with descriptions of 400 miles of side trails, also shown on the maps.

#107—2016 book & 3 maps-\$38.95 (\$35.06)

#125—Northern-section map/1:62,500-\$11.95 (\$10.76)

#126—Central-section map/1:62,500-\$11.95 (\$10.76)

#127—Southern-section map/1:63,360-\$11.95 (\$10.76)



Central Virginia

From the southern end of Shenandoah National Park near Waynesboro to the New River at Pearisburg. Text in unidirectional format.

#108—2014 book and 2 map sheets-\$29.95 (\$26.96)

#129N — Maps only/1:63,360 – \$24.95 (\$22.46)



Southwest Virginia

From the New River at Pearisburg south to the Tennessee line near Damascus. Text in unidirectional format.

#109—2015 book and 2 map sheets-\$29.95 (\$26.96)

#131N—Maps only/1:63,360-\$24.95 (\$22.46)



Tennessee/North Carolina

From the Virginia border near Damascus south through the Great Smoky Mountains National Park. Text in unidirectional format.

#110—2016 book & 3 map sheets-\$29.95 (\$26.96)

#133—Maps north of the park/1:63,360-\$24.95 (\$22.46)

#134—Park map (2010)/1:62,500-\$11.95 (\$10.76)



North Carolina/Georgia

From the northern (eastern) end of the Great Smoky Mountains National Park south to Springer Mountain in Georgia. Text in unidirectional format.

#111—2016 book & 3 map sheets-\$29.95 (\$26.96)

#134—Park map (2010)/1:62,500-\$11.95 (\$10.76)

#135—Maps south of the park/1:63,360-\$24.95 (\$22.46).



No

The Famous Guide Special (for ATC Members Only)



Orders accepted only by telephone until December 4; on line and by telephone after that. Special expires at midnight, December 19, 2018. Packages begin to ship in December. All 11 guide sets and the 2019 Data Book for one-third off retail...an ATC tradition for a quarter-century! **#100**—\$246.00

All guides the rest of the year:

#112—\$360.50 (\$324.45)



Appalachian Trail Data Book

The best buy in the catalogue! Pocket-sized handbook of mileages between features and facilities, updated late each year: an indispensable summary of guidebook basics since 1977. Daniel D. Chazin, editor. NEW EDITION

#141-19-2019 edition (December 2018)—\$6.95 (\$6.26)



Appalachian Trail Thru-Hikers' Companion

The Appalachian Long Distance Hikers Association (AL-DHA) and ATC join their volunteer forces to produce the official guide for hikers to Trail-town services, plus the latest mileage, relocation, and shelter information; updated each fall by hiker volunteers. Includes elevation profiles and revised maps (and more of them). NEW EDITION #202-19-2019 edition (December 2018)—\$14.95 (13.46)

Appalachian Trail Book of Profiles

The most relaxed hikers all know to plan their days by looking ahead at the land's ups-and-downs. Here is a compilation of elevation profiles of the entire Trail in 23-mile seqments, produced by professional cartographers. The 9" x 6" pages are perforated, for those who want to take just pages needed for that hike. (2014 mileages)

#140-\$9.95 (\$8.96)



by Frank and Victoria Loque and Leonard Adkins Charts, maps, and descriptions for day hikes on all parts of the Trail. **NEW EDITION**

#148—\$18.95 (\$17.06)




by Frank and Victoria Logue and Leonard Adkins This book will guide you to some of the best weekend backpacks, with schematic maps. **NEW EDITION**

#149—\$18.95 (\$17.06)















Best Hikes of the Appalachian Trail: New England

by Lafe Low

Descriptions, photographs, maps, profiles, and charts for 45 day-hikes for hikers of all experience levels (including kids) on the Appalachian Trail in its five northernmost states.

#113—\$17.95 (\$16.16)

Best Hikes of the Appalachian Trail: Mid-Atlantic

by Matt Willen

Descriptions, photographs, maps, profiles, and charts for 45 day-hikes between New York and the Potomac River.

#114—\$17.95 (\$16.16)

Best Hikes of the Appalachian Trail: South

by Johnny Molloy

Descriptions, photographs, maps, profiles, and charts for 45 day-hikes from the Potomac south to Springer Mountain.

#117—\$17.95 (\$16.16)

ALTERNATIVE MAPS

National Geographic Maps, with some ATC assistance, produces a new approach to hiking maps—brochures rather than fold-out sheets. Each covers about 168 miles of the Appalachian Trail and has the signature National Geographic appearance. Each is \$14.95 (\$13.46); please use the item numbers below when ordering. See page 6 for a limited-time, special boxed set!

#1038—Springer Mountain to Davenport Gap (north end of Smokies)

#1037—Davenport Gap to Damascus, Va.

#1036—Damascus to Bailey Gap, Va. (north of Pearisburg)

#1035—Bailey Gap to Calf Mountain (Shenandoah NP)

#1034—Calf Mountain to Raven Rock. Md.

#1033—Raven Rock to Swatara Gap, Pa.

#1032—Swatara Gap to Delaware Water Gap

#1031—Delaware Water Gap to Schaghticoke Mountain (N.Y./Conn. Line)

#1030—Schaghticoke Mountain to East Mountain, Mass.

#1029—East Mountain to Hanover, N.H.

#1028—Hanover to Mt. Carlo, N.H.

#1027—Mt. Carlo to Pleasant Pond, Maine

#1026—Pleasant Pond to Katahdin



Working our Web site: To claim your ATC member discount, enter atcmember as a promo code at check-out. Products appear on line when they are in the warehouse. To order in advance (Thru-Hikers' Companion, etc.), please call, toll-free, (888) 287-8673. And, no, Amazon won't have it before us.

APPALACHIAN TRAIL HIKING

HISTORY



Walking the Appalachian Trail

by Larry Luxenberg

Thru-hiker weaves history and the accounts of several dozen 2,000-milers with the how and the why of walking the A.T.

#231-\$21.95 (\$19.96)

PLANNING



Appalachian Trail Thru-Hike Planner

A rip-out-the-pages workbook of checklists, mail drops, etc., updated in 2015. Based on experiences of dozens of thru-hikers and observations by the staff and volunteers. Food, equipment, money, weather, shelters, towns—all in fewer than 100 easy-to-read pages.

#203—\$11.95 (\$10.76)



The Appalachian Trail Hiker

by Frank and Victoria Logue

One of the most popular guides for preparing for a hike of any length on the A.T.; the distilled advice of more than three dozen thru-hikers.

#205—\$14.95 (\$13.46)



Long-Distance Hiking on the Appalachian Trail for the Older Adventurer

by David Ryan

"Older" being more than 50. In 88 pages, Ryan helps his peers walk through the decisions and research necessary to meet the challenge of the Appalachian Trail. Second edition. #241-\$11.50 (\$10.35)




The Appalachian Trail Food Planner

by Lou Adsmond

A.T. hikers generally need 4,000 calories or more a day—and have to carry it all on their backs! Adsmond combines "food drop" planning and schedules, recipes, and clip-out instructions designed to make it happen well. Spiral-bound.

#502—\$18.95 (\$17.06)



The A.T. Guide (Northbound)

by David Miller

With a horizontal and icon-centric format, this guidebook for A.T. hikes aligns landmarks to elevation profiles in an at-a-glance fashion, rather than tables, with text and 80 town maps to fill out the guidance.

#234-19—\$15.95 (\$14.36) (January 2019)


The Appalachian Trail by Day Hikes:

Tips for the Timid

by Polly Schoning

How to break up the Trail into day hikes for the "nonsuper" hiker, with tips derived from years of experiencing the A.T. this way.

#506—\$14.95 (\$13.46)



How to Hike the A.T.:

The Nitty-Gritty Details of a Long-Distance Trek

by Michelle Ray

From budget advice through nutrition, culture, weather, resupply—all aimed to making your dream come true. Illustrated

#222—\$18.95 (\$17.06)



Get Your Kids Hiking

by Jeff Alt

Loaded with everything you need to know to hit the trail with kids; from gear to simple proven techniques that will make your hike safe and fun. Tailored advice, menus, checklists.

#636—\$13.95 (\$12.56)



Families on Foot: Urban Hikes to Backyard Treks and National Park Adventures

by Jennifer Pharr Davis and Brew Davis Practical advice to make hiking more fun for families. A young couple with two young children provides ways to engage kids of all ages with nature.

#610—\$17.95 (\$16.16)



Descriptions of 52 edible plants, on a plastic belt ring; works for playing a favorite card game, too.

#406—\$8.00 (\$7.20)



Hiking through History: Civil War Sites on the Appalachian Trail

by Leanna Joyner

A walk through the substantial slice of the history embedded in the Appalachian Trail corridor—from Underground Railroad sites and W.E.B. Du Bois' birth-



place in New England to the Union occupation of presentday Hot Springs, N.C. Each site has a map for a quick hike (25 in all), and most have current and contemporary photographs. Extensively researched on foot and in library by a thru-hiker and now ATC trailmanagement staff member. A Foreword Reviews 2015 Book of the Year.

#525—\$24.95 (\$22.46)





The Appalachian Trail Day Hikers' Guide: Downhill to Fine Wine and Accomodations (Georgia, North Carolina & Tennessee)

By Carol and Jim Steiner

Turn a day-hike (with maps and profiles) into an in-town adventure in these three southern states. **NEW**

#516—\$22.95 (\$20.66)

HIKING MEMOIRS



Walking with Spring

by Earl V. Shaffer

First thru-hiker lyrically tells the story of his fabled 1948 walk from Georgia to Maine, with his own photographs—a story recounted across the hiking world in 1998 when he did it for the third time, at age 79.

#208—\$8.95 (\$8.06)




In Beauty May She Walk:

Hiking the Appalachian Trail at 60

by Leslie Mass

This college administrator's well-written account is full of rich detail about the journey and the personal growth that resulted from it, said *Library Journal*.

#248PB—\$21.95 (\$19.76)



A Walk for Sunshine

by Jeff Alt

A humorous, inspirational account of a young man who thruhiked to raise money for those with cerebral palsy, such as his brother; includes a how-to chapter for such hikes. Winner of three "Best Book" awards. 20th-anniversary edition.

#216—\$15.95 (\$14.36)




As Far as the Eye Can See

by David Brill

The fourth edition of this popular, well-written account of a 1970s thru-hike, with new chapters recounting midlife returns to the Trail

#212—\$19.95 (\$17.96)



A Walk in the Woods: Rediscovering

America on the Appalachian Trail

by Bill Bryson

The best-selling book ever about the A.T. (in hardcover and softcover and on audiotape)—a travel writer's humorous view of backpacking, thru-hikers, the countryside, and, once in a while, himself.

#520—\$15.99 (\$14.39)



Just Passin' Thru: A Vintage Store, the Appalachian Trail, and a Cast of Unforgettable Characters

by Winton Porter

Former owner of Mountain Crossings recounts in engaging, sometimes irreverent, and even poignant prose—eight years of stories of thru-hikers from mile 30 of the northbound Trail.

#233—\$14.95 (\$13.46)



The Trail of My Life: The Gene Espy Story

by Gene Espy

The second thru-hiker (1951) of the A.T., still active in his eighties, tells his story—in the context of a 24-year-old rural Georgia boy who always sought and found adventure...and spiritual retreat. *Autographed*.

#223—\$19.95 (\$17.96)



A Woman's Journey

by Cindy Ross

An early classic of 2,000-miler memoirs, the charcoal illustrations by the author accent the ups and downs of her two section hikes in the late 1970s.

#209—\$11.95 (\$10.76)



Ellie's Long Walk:

The True Story of Two Friends on the Appalachian Trail

by Pam Flowers

The story of Flowers' southbound thru-hike with Ellie, a rescue dog from Wasilla, Alaska.

#245—\$11.99 (\$10.79)



AWOL on the Appalachian Trail

by David Miller

A 41-year-old engineer—with a wife and three children at home and "nothing wrong with my life"—quits his job and heads out on a journey of liberation from routine. And, for other reasons.


#213—\$14.95 (\$13.46)



The Long Start to the Journey (DVD)

Chris Gallaway's 73-minute emotional roller-coaster from his 2013 thru-hike—filmed on the Trail but with off-Trail interviews for perspective.

#514—\$21.65 (\$19.49)



Becoming Odyssaa

Epic Adventures on the Appalachian Trail

by Jennifer Pharr Davis

Setting out alone, Jennifer transitions from overconfident college grad to Trail student, finding kindness, humor, horror, and situations she never imagined. An extraordinarily well-written account.

#218PB—\$15.95 (\$14.36)



The Pursuit of Endurance: Harnessing the Record-Breaking Power of Stregnth and Resilience

by Jennifer Pharr Davis

Davis here reveals the secrets and habits behind endurance as she chronicles her incredible accomplishments in the world of endurance hiking, backpacking, and trail running. With a storyteller's ear for fascinating detail and description, Davis takes readers along as she trains, ana-

lyzing and trail-testing the theories and methodologies espoused by her star-studded roster of mentors and previous and future record-holders she contacted. **NEW**

#519—\$27.00 (\$24.30)

Forest Bathing Retreat: Find Wholeness in the Company of Trees by Hannah Fries

FOREST

Recent research finds that time spent in the forest doesn't just feel good but is, in fact, good for you. Inspired by the Japanese concept of forest bathing, poet Hannah Fries invites readers to bask in the company of trees, whether in a city park or a rural nature preserve. **NEW**

#620-\$14.95 (\$13.46)

To encourage planning ahead, we offer the **Thru-hiker Starter Pack:** The current *A.T. Data Book*, current *Appalachian Trail Thru-Hikers' Companion*, and the *A.T. Thru-Hike Planner*, at a 10% discount.

#200—\$30.46 (\$27.41)



Boxed Set of National Geographic Appalachian Trail Maps. Enclosed in a finely crafted wooden box is the entire set 13 National Geographic Maps booklet-style maps (see page 3).

NEW & AVAILABLE ONLY FOR A LIMITED TIME.

#1040—\$149.95 (\$134.96)

Appalachian Trail Passport



An official-looking, one-ounce passport to record your trips along the Appalachian Trail. Most hostels, hiker-friendly lodgings, and outfitters have a personalized stamper for you to add to your collection. Stamping locations can be found at other key points. This document makes for a truly memorable keepsake for hikers of any distance.

#448—\$7.50 (\$6.75)

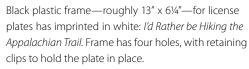
AN AND THE STREET

Appalachian Trail Cards

A full deck of playing cards with 52 different photographs of Trail landmarks. Each landmark has the mileage from the southern terminus and a tidbit of other historical or helpful information about it. Created by author/photographer Jon "Grey Goose" Hoffman, who hiked the A.T. in 2006.

#404—\$9.00 (\$8.10)

License Plate Frame



#916—\$5.40 (\$4.86)



Katahdin Summit Sign Photo Holder. A handmade miniature (8¾" x 5") of the sign thousands walk miles to touch: a perfect desk-top souvenir for those who have done it and those who aspire. Some use it as a holder for their own or a loved one's summit photograph. Made in Pennsylvania by 2015 thru-hiker Nathan Harrington.



#841—\$70.00 (\$63.00)

GAME

The Appalachian Trail Game

An ATC-supported, hiker- and kid-tested trivia game for ages 6+, designed to teach about the A.T. and Leave No Trace. The basic version, made for travel, has two card decks and playing map.

#815—\$30.00 (\$27.00)



FICTION & FUN



Nature Girl

by Jane Kelley

Ages 8–12. Eleven-year-old Megan, stuck in "wilderness Vermont" with no cell, gets lost on the A.T. with her humor and little dog and decides to hike to her friend in Massachusetts. **#528**—\$7.99 (\$7.19)

Thru: An Appalachian Trail Love Story

by Richard Judy

Diverse group of thru-hikers works out the culture's and their own ups and downs on the way to Katahdin. *Adult*.

#249—\$15.99 (\$14.39)





The Adventures of Bubba Jones: Time Traveling through the Great Smoky Mountains

The Adventures of Bubba Jones: Time Traveling through Shenandoah National Park by Jeff Alt

Ages 8–12. Tommy ("Bubba Jones") and sister Jenny use their inherited time-traveling skills to *really* explore the Smokies, from First Americans to FDR to Earl Shaffer, in an illustrated romp. Next in the series takes them to Shenandoah and trips from the dinosaurs to the Depression.

#542–Smokies—\$9.99 (\$8.99)

#534-Shenandoah—\$9.99 (\$8.99)

PLANNING AN A.T. HIKE?

Thinking about a thru-hike or just a day trip? ATC's Web site—www.appalachiantrail.org—has a cyberton of free information for planning hikes of any length on the Appalachian Trail and links to other sites. It's in the *Explore the Trail* section. Other sections tell what we do to take care of the Trail and how you can help support that work.

HEAD TO TOES

A.T. Knit Cap

Just in time for winter is the green/black Wonder knit cap from Top of the World, high quality, thick-knit, and emblazoned with the A.T. monogram.





A.T. Trucker's Hats

Mesh around the back helps keep you cool. We offer two—denim from American Backcountry (left) and navy from Crown Trails Headwear (right).

#340 (denim)—\$22.65 (\$20.39)

#335 (navy)—\$22.65 (\$20.39)



Forest-Green Cap

Adjustable forest-green cap in 100% soft-cotton with the A.T. monogram embroidered in tone-on-tone.

#312—\$15.00 (\$13.50)



Khaki Cap

Adjustable khaki cap with the ATC logo embroidered in blue and green.

#847—\$15.00 (\$13.50)



Black Cap

Adjustable black cap with the ATC logo embroidered in silver: 100% soft-cotton.

#820-\$15.00 (\$13.50)



Mesh-Sides Cap

Lightweight, tan, wicking, mesh-sides cap with a hard brim and the A.T. symbol and legend embroidered above the brim.

#349—\$27.00 (\$24.30)



Blaze Caps

A white blaze splashed on either dark brown or camo (which has an open mesh back).

#324-camo— \$15.00 (\$13.50)

#326-brown— \$15.00 (\$13.50)



Merino Wool Buff

Four-season comfort and protection in 100% lightweight Merino wool.

#336—\$29.00 (\$26.10)



Wicking Bucket Hat

A lightweight "floppy hat" that keeps the sun off your neck and ears and wicks off the sweat. In gray-tan, with A.T. symbol and legend embroidered above the brim; 100% polyester. Sizes are S/M and L/XL.

#315-S/M—\$36.45 (\$32.81)

#315-L/X-\$36.45 (\$32.81)



The ATC Original Buff®



#328—\$28.35 (\$25.52)

The Appalachian Trail Tapestry Buff

Buff Inc. created this A.T. tapestry of flora and fauna for a special, eye-popping variation of its seamless, wicking headwear/neck-wear—part of a Triple Crown trails celebration. **NEW**

#332—\$27.50 (\$24.75)



A.T. Blubandoo® Cooling Neckwear or Headwear

Soak it in water for 5 minutes and stay cool for hours! Refrigeration not needed—a mountain stream will do. The Blubandoo contains nontoxic polymer

crystals that evolve into a gel when soaked in water; reusable many times. It can take several days before one dries back into its original state. In navy blue.

#346—\$17.50 (\$15.75)

Diamonds & Bootprints Bandannas

A.T. logos and bootprints adorn all-cotton bandannas. Set includes one each: navy, red, and cream.

#317—\$8.60 each (\$7.74); please specify color

#317ST—Set of 3, \$20.65 (\$18.59)



APPALACHIAN TRA

A.T. Fabric Belt

An exclusive pattern by Thomas Bates & Co., incorporating the Trail-marker diamond in a moonlit forest scene. One size fits waists up to 42 inches; 11/4"-wide fabric.

#334—\$17.89 (\$16.10)



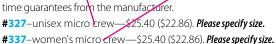


ATC/Darn Tough Vermont® Socks

With an ATC icon on the top, the hugely popular original has undergone a make-over and is now in a charcoal color (top left) and has two siblings: a sister (right) in heather moss and a ¼-length in dark oatmeal (below right). Made in Vermont



with fine-gauge Merino wool, nylon, and Lycra, the 34-height micro crew" socks wick moisture, with reinforced and cashioned heel and toe. The unisex styles come in small, medium, large, and extralarge and the designed-for-women pairs in small, medjum, and large, with life-







ATC/Point6 Crew Socks

Sock-maker Point6 designed these stone-colored crew socks especially for ATC. Made of 62 percent merino wool, 30 percent nylon, and 8 percent spandex, they come in *medium* and *large*. Made in the USA. They boast itch-free comfort and moisture and odor control and are 100 percent guaranteed by the manufacturer.



#316—\$29.00 (\$26.10) *Please specify size.*



Appalachian Trail Farm to Feet Socks

North Carolina-based Farm to Feet in 2017 launched a series of technical styles based on Appalachian Trail landmarks. Shown here is the Harpers Ferry style. Lightweight, cushioned, and durable, these are 57% Merino wool, 40% nylon, and 3% Lycra. Available in

small (4-6½), medium (7-9½), and large (10-12½). Wholly made in the U.S.A. **#344**—\$29.50 (\$26.55) *Please specify size.*

TRAIL-MAINTAINERS' CORNER



Appalachian Trail Design, Construction, and Maintenance

by Bill Birchard, Bob Proudman, & the ATC Conservation Staff Second modern edition of ATC's primary stewardship manual—a must for A.T. maintainers and a great look "behind the scenes" for any Trail friend.

#508—\$14.95 (\$13.46)

#508M — Maintainer's price: \$7.95



Appalachian Trail Fieldbook: Maintenance and Rehabilitation Guidelines for Volunteers

Second edition, revised primarily by ATC Deep South Regional Director Morgan Sommerville. Pocket-sized and spiral-bound, a field guide to essential aspects of A.T. design, construction, and maintenance.

#501—\$4.95 (\$4.46)

#501M—Maintainer's price: \$2.50



Leave No Trace on the A.T. Hangtag

Perfect for those who want to teach the principles of Leave No Trace, especially as crafted for the A.T. Keep this 3" x 5" hangtag on your pack for a constant reference.

#**422**—45¢ (41¢)

APPALACHIAN TRAIL JEWELRY



Custom pendants from Maggie's Farm. Both are handcrafted in clay and kiln-fired, about 1½" long and 1¼" wide, on 20" paracord with a matching button to adjust the length.



#840-boot prints—\$17.25 (\$15.53)

#924-A.T. monogram—\$17.25 (\$15.53)

Tarma Designs, long known for its environmentally sensitive and fair-trade products, produced a line of unique pendants, earrings, and other items that celebrate the Appalachian Trail and a love of the outdoors. Most are made of recycled stainless steel with a sandblasted finish, although some, as noted, are in white bronze (made in the United States).



Trail Marker

White-bronze pendant with a black 20-inch adjustable cord.

#844-\$37.50 (\$33.75)

White-bronze earrings-#845—\$31.99 (\$28.79)



The A.T. monogram, about 8 b 9.5 mm.

#902—\$31.99 (\$28.79)



Blaze



A blaze (top right) is featured as a pendant on a black, 20-inch adjustable cord and as earrings, both stainless steel.

#823-Blaze pendant—\$37.50 (\$33.75) #846-Blaze earrings—\$31.99 (\$28.79)





The sunrise image from the ATC logo is featured as a stainless-steel pendant on a black, 20-inch adjustable cord and as earrings.

#822–ATC logo pendant—\$37.50 (\$33.75)

#830-ATC logo earrings—\$31.99 (\$28.79)

Charms

The A.T. monogram (#832) and the ATC logo (#843) also are available as small charms to add to a bracelet, at \$19.00 (\$17.10) each.



A.T. Hiker Commemorative Medal.

This 3½"-inch medal is a great way to represent the amazing achievement of hiking the Appalachian Trail. The medal is made of high-quality, lead-free, zinc alloy with three-dimensional details and colors applied by hand. It weighs 4 oz. and comes with a 1½-inch greenand-black ribbon. NEW









T005



T006



T001



T043



T086



T085

APPALACHIAN TRAIL T-SHIRTS

Shirts, unless noted otherwise, are short-sleeved, unisex, loose-fitting, and available in adult sizes medium, large, extralarge, and XX. Remaining stock of previous designs can be found at the online Ultimate A.T. Store (<www.atctrailstore.org>), where you can also see many more photographic views of all shirts. Several are made of a soft "bi-blend" of 52% cotton/48% polyester. All XX shirts are \$2.00 (\$1.80) more.

Appalachian Trail Topo. Cotton or wicking T, shortsleeved or long, the A.T. marker-on-topo design—a 25year staple of American Backcountry—is on the back with ATC trademarks on the chest. The cotton (#T005) is in a soft "brick" in small through XX. The wicking version in sage (#T006) is a 100% ring-spun polyester, in small through XX.

#T005-cotton—\$26.45 (\$23.81)

#T006-wicking-\$30.95 (\$27.86)

The Blaze. Simple enough for you to explain what it's all about: a single white blaze on the front of a sage cotton shirt, the A.T. diamond below the neck on the back...or a modern **wicking** version (spun polyester) in deep blue...or a long-sleeved dark heather gray, a blend of 52% cotton/48% polyester. The short-sleeved are available in sizes small through XX; long-sleeved, medium through XX.

#T001-cotton—\$26.45 (\$23.81)

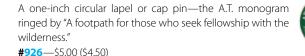
#T043-wicking—\$30.95 (\$27.86)

#T086-long-sleeved; blend-\$32.95 (\$29.66) NEW

A.T. Compass. Compass points encircle a southern Appalachians setting and the quote, "Those who dream the most do the most." An American Backcountry classic now in a "bi-blend" of soft 52% cotton/48% polyester on olive. Available in small, too.

#T085-\$26.45 (\$23.81)

••••• **PINS**





The official National Park Service symbol for the Appalachian National Scenic Trail.

#940—\$5.00 (\$4.50)







A limited-edition pin commemorating the 50th anniversary of the National Trails system Act.

#946—\$6.99 (\$6.29)

#T017—\$26.45 (\$23.81)

the Trail across its 14 states. **NEW**

Trailworthy. A new American Backcountry design: Your basic weathered long-distance hiker on the front and a map of the A.T. across the back, with the A.T. diamond as an anchor. Bi-blend. NEW

A.T. Map. Now on a "natural-colored" dirt-dyed cot-

ton fabric, this Earth Creations design features a map of

#T090—\$26.45 (\$23.81)

ATC Logo. A tone-on-tone A.T. Conservancy sunrise on the chest of a charcoal-gray cotton shirt from Liberty Graphics. **NEW**

#T025—\$28.95 (\$26.06)

Mountaintop Sunrise. One of those perfect moments. The design is on a medium-green Coolmax (wicking) shirt from Earth Creations. Available in medium through extralarge.

#T056—\$28.50 (\$25.65)

Forest Wilderness. "The surest way into the universe is through a forest wilderness" is the John Muir quote anchoring this Liberty Graphics image on a dark-green cotton shirt with an A.T. diamond on the collar. NEW

#T092—\$28.95 (\$26.06)

May the Forest Be with You. Immersion in the eastern forests is central to the Appalachian Trail experience, even General Dodonna would agree. Available in small, also, in soft 52% cotton/48% polyester.

#T073— \$24.95 (\$22.46)

A.T. Triangle Badge. A popular new design from American Backcountry, with the A.T. diamond below the design on the back of a slate shirt made of soft 52% cotton/48% polyester.

#T083—\$24.95 (\$22.46)





T090



T056



T025



T092



T073



T083

A.T. Pullover Hoody

In heather blue, a soft-but-warm, lightweight hoody in 55% ringspun cotton and 45% polyester, with "Appalachian Trail - Established 1937" in a circle around a hiker figure and "Georgia to Maine." **NEW**

#355-\$35.00 (\$31.50)



Images of America Series

Each of these volumes by A.T. volunteers includes more than 200 vintage photographs—many never before published—from personal collections and the archives of ATC, clubs, and Trail states' museums.



Along Maine's Appalachian Trail

by David B. Field

#503—\$21.99 (\$19.79)

Along the Appalachian Trail: Massachusetts, **Vermont, and New Hampshire**

by Leonard M. Adkins

#511—\$21.99 (\$19.79)

Along the Appalachian Trail in New Jersey, New York, and Connecticut

by Leonard M. Adkins

#538—\$21.99 (\$19.79)

Along the Appalachian Trail: West Virginia, Maryland, and Pennsylvania

by Leonard M. Adkins

#547—\$21.99 (\$19.79)



Along Virginia's Appalachian Trail

by Leonard M. Adkins

#549—\$21.99 (\$19.79)

Along the Appalachian Trail: Georgia, North Carolina, and Tennessee

by Leonard M. Adkins

#522—\$21.99 (\$19.79)

OFFICIAL ATC CALENDAR


For 2019, our 12" x 12" wall calendar, with 12 views of or from the A.T., features on the cover a sunset view of the Shenandoah Valley from the Trail in the park With a full-page grid for each month inside.

#403-19—\$14.99 (\$13.49)

#403-195—Three 2019 calendars for

\$40.47 (\$36.42)

The 2020 calendar (#403-20) will be available in July 2019; see the Web site in the summer for another stunning cover.



POSTERS

Strip Map

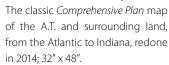


The at-a-glance strip map of the entire Trail, derived from the official National Park Service brochure. We offer two versions: a paper map (9½" x 48") and the same map mounted on half-inch board and laminated to a write-on finish.

#400—A.T. Strip Map-\$4.25 (\$3.83)

#401—Laminated/mounted Strip Map-\$58.00 (\$52.20)

Classic A.T. Poster Map



#402—\$9.75 (\$8.78)



National Geographic Maps' Poster Map

Drawing on ATC sources, National Geographic Maps created this stunning 18" x 48" poster of the Appalachian Trail—a definite hit ever since its debuts last summer. It features relief, the elevation profile along the side, every shelter, and a mileage table at the bottom. In plain paper and laminated versions; ships rolled.

#413—\$16.95 (\$15.26)

#413-L-laminated—\$24.95 (\$22.46)





#405—\$12.95 (\$11.66)



"Wipe Trail Dirt Here" Doormat

After you or a loved one spends time on the Trail, this 27" x 18" door mat is the perfect welcome home. Made in the United States from 100% Olefin indoor/outdoor carpet and printed with color-fast black ink. Bound with stitched edges. (Actually, the real treat is the



lengthy warning label on the back that begins, "Do not use mat as a projectile....") NEW

#849—\$21.75 (\$19.58)

Working our Web site: To claim your ATC member discount, enter atcmember as a promo code during check-out. Products appear on line when they are in stock. To order in advance, please call, toll-free, (888) 287-8673.

ACCESSORIES

ENO/ATC Hammock & Strap Set

Eagles Nest Outfitters of Asheville, N.C., made a special edition—emblazoned with the ATC logo—of its DoubleNest hammock, "big enough for two and palatial for one," sold with its tree-friendly SlapStrap Pro suspension system. Strap and ham-



mock support up to 400 pounds but together weigh only 34 ounces. The hammock is made of breathable, quick-drying nylon and measures 6'8" x 9'4". #313-\$121.00 (\$108.90)



Bear Vault Bear-Resistant Food Canisters

Canisters are required in one Georgia stretch and could be required for other areas as black-bear incursions rise. These are Forest Service-recommended for Appalachian Trail backpacking. The BV450 weighs 2 pounds, 1 ounce, before adding 4 days of food; the BV500, 8 ounces more before adding 7 days'. Built-in guides keep tie-down straps in place.

#923-SM-BV450—\$71.99 (\$64.79) **#923-LG**-BV500—\$85.99 (\$77.39)



Thirty-two-ounce, wide-mouth Nalgene™ water bottle in green, with the ATC logo—glows in the dark!



The classic 27-ounce Klean Kanteen bottle with a twist: topo lines from an iconic spot on the Appalachian Trail (really), with the line of the Trail running across above the A.T. diamond. Brushed stainless steel with a loop cap. Seen all across America last year.

#831—\$31.50 (\$28.35)



Three-inch, dark-green A.T.-marked carabiner with a small compass on one side and a thermometer on the other. **NEW**





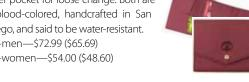
A.T. Wallets for Men and Women

The A.T. diamond is hot-stamped onto the Lookout (left) leather wallet from the Mule line, and the ATC sunrise icon is embroidered on the front of the nylon Palm for women (right). Both have RFID protection for cards and identity. Ripstop, waterresistant nylon interiors hold 12–20 cards; pockets for cash and receipts. The Lookout (41/4" x 3") for men is built with 100% vegetable-tanned leather. The Palm

(51/8" x 41/8") is made of durable nylon and zipper pocket for loose change. Both are oxblood-colored, handcrafted in San Diego, and said to be water-resistant.

#827-men—\$72.99 (\$65.69)

#927-women—\$54.00 (\$48.60)





Waterproof Telephone Tote. Slide device (iPhone 6, Galaxy, other, with most cases up to 7" x 31/2") into front and firmly zip-seal it closed. Protection from rain, sand, dirt, water, snowwith the A.T. diamond to set it apart.

#836-\$29.99 (\$26.99)

A.T. Luggage Tag

A sturdy, metal, 3½" x 2¼" luggage tag sporting ATC trademarks on either side. The wire attachment can double as a luggage lock, and the tag has space inside for a business card or other identification



#907—\$7.50 (\$6.75)

ATC LuminAID Lantern & Charger. A 6-inch-cube solar lantern collapses to 1" and has an adjustable strap to hang it in a tree or tent, with our logo on the bottom. Runs 3 to 50 hours, depending on the mode. Built-in battery recharges most phones and boosts a tablet. Recharges by USB or solar panel (in 12-14 hours), even in overcast skies.



#936—\$45.00 (\$40.50)

PATCHES

This round, blue-and-yellow patch with the A.T. monogram is universally recognized. Also available are crescent "rockers" for that patch that designate ATC membership, a complete hike of the Trail, or service as an A.T. maintainer. Special patches—for Conservancy regular members and life members—are sold to those qualified.



A.T. Patch **#300**—\$3.25 (\$2.93)



ATC Member Patch #320—(90¢)



ATC Life-Member Patch #301—(\$1.25)



Member Rocker #305—(90¢)



2,000-Miler Rocker #**306**—1.35¢ (\$1.22)



ATC Life-Member Rocker #307—(\$1.00)

A.T. Maintainer Rocker #308—\$2,25 (\$2,03)



State Patches

Doing the A.T. state-by-state? Collect a patch for each with the reverse coloring of the classic A.T. patch above, with the name of the state below the monogram.

#343-specify state—\$4.85 (\$4.37) #343SET-All 14 state patches—\$61.00 (\$54.90)

14-State Challenge Patch. Have you taken ATC's 14-state challenge—taking in the Trail in bite-sized pieces in each state? This patch is for you. To learn more about the challenge, check out the blog at the bottom of the store's home page or search for it at www.appalachiantrail.org.



#304—\$3.00 (\$2.70)

HOLIDAY DECORATIONS

These 2¼"-round Appalachian Trail ornaments are handcrafted by Brass One in brass, copper, and nickel silver:

Backpacker

With mountain ridges and the A.T. logo. **ATC Exclusive**.

#900—\$20.00 (\$18.00)



Mountain Lake/Two Hikers

Two hikers with a mountain lake in the background, with the A.T. diamond on the chain. **ATC Exclusive**.

#901—\$20.00 (\$18.00)



Katahdin for Your Tree. An ancient craft tradition—hand-painting glass from the inside out—comes to the A.T. in a gift box. **ATC Exclusive**.

#824—\$22.75 (\$20.48)



Petroglyph Hiker (rock)

With "Appalachian Trail" under hiker, 21/2" by 13/4".

#929—\$5.75 (\$5.18)

Pewter Monogram. New for 2018, a handcrafted A.T. monogram ornament made from the finest grade of lead-free pewter. Each piece is individually crafted by traditional methods and will not tarnish. Comes with a short, green bow and is about 3"x 2".

#842-\$9.95 (\$8.96)



THE REPORT OF THE PERSON NAMED IN COLUMN TWO IS NOT THE PERSON NAMED IN COLUMN TWO IS NAMED IN COLUMN TWO

NOT ROUTINE KEYCHAINS

Two keychains, one more whimsical than the other, with A.T. marks. The metal foot doubles as a bottle opener. The split-in-two webbed version is ideal for sharing a set of car keys when leaving vehicles at different ends of a hike.

#806-fabric keychain—\$5.45 (\$4.91)

#918-foot keychain/opener—\$5.45 (\$4.91)





A.T. Challenge Coin. A "challenge coin" culture is emerging among A.T. hikers wanting to commemorate their achievements with their peers. Highly polished silver metal, about 2" round.

NEW

#828—\$11.99 (\$10.79)



SAFETY



Insect Shield Buff

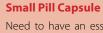
Invisible, odorless repellent lasts through 70 washings to ward off ticks, mosquitoes, flies, no-see-ums, *etc.* Blocks UV rays, wicks moisture, controls odor.

#339—\$29.00 (\$26.10)

Blaze-orange cotton, 22" square, is covered with all

sorts of safety tips that directly relate to A.T. hiking:

avoiding hypothermia, identifying ticks and "poi-



Need to have an essential pill no farther away than your keychain or zipper clasp or necklace? This is the perfect solution, $2\frac{3}{8}$ " long and $\frac{5}{8}$ " in diameter.

#928—\$3.25 (\$2.93)



The Don't Die Out There Deck

Compact deck of playing cards contains basic tips on what to do in emergencies.

#600—\$7.95 (\$7.16)



Blaze-Orange Buff

Not only a safety accessory during hunting seasons, it also blocks 95% of ultraviolet sun rays and wicks moisture, but, like all Buffs, protects from cold and wind, stretches, can be worn 12 ways, and is 100% seamless..

#331—\$29.00 (\$26.10)



sonous" plants, basic navigation, *et al.* **#322**—\$9.15 (\$8.24)

"Safety Hankie"



A.T. Whistle

The best way to call for help. Sporty-looking, too.

#818—\$4.85 (\$4.37)

(see also maps, your basic survival tool, page 2)

SOUVENIRS



Replica Trail Marker

These lighter-weight metal Trail markers—the sign of the A.T. almost since the beginning—make ideal at-home souvenirs. (Leave the few remaining others on the A.T., please.) **#934**—\$11.50 (\$10.35)

DECALS

All are dark green with adhesive backs. The monogram and hiker are ringed with "A footpath for those who seek fellowship with the wilderness." The maintainer's features a pulaski and clippers, with "Appalachian Trail Maintainer." Each is \$1.65 (\$1.49).







#414—Monogram **#418**—A.T. Hiker

#416—Maintainer

MAGNETS

"I'd rather be hiking the Appalachian Trail"

 $1\frac{5}{8}$ " x $2\frac{1}{4}$ ", lightweight and flexible.

#903—\$1.89 (\$1.70)



ATC Logo

 $3\frac{1}{4}$ " x $2\frac{1}{4}$ ", lightweight and flexible.

#914—\$3.00 (\$2.70)



AT Oval

51/8" x 31/2", lightweight and flexible; holds on vehicles.

#945—\$3.25 (\$2.93)



The size of an A.T. blaze (2" x 6"), lightweight and flexible.

#904—\$3.75 (\$3.38)



Katahdin Sign

How's this for refrigerator inspiration? About 2½" wide. **#932**—\$3.25 (\$2.93)



Springer Mountain Plaque

A 3¼" x 2¼" magnet from a photograph of the bronze plaque at the southern first footstep. **NEW**

#829-\$3.25 (\$2.93)



A mountain scene and "Appalachian Trail" on a smooth river rock. Magnet is on the back.

#938—\$4.75 (\$4.28)



For the Bumper

These magnets belongs on the vehicle of every A.T hiker. The "Take a Hike" (#939) saying is accompanied by the white blaze, A.T.



monogram, and ATC logo. "May the forest be with you"

(#937) is accompanied by the blaze and A.T. monogram. Each is \$6.75 (\$6.08). NEW



MUGS & TUMBLERS & SHOTS

Carabiner Mug

An 8-ounce, stainless-steel, double-wall-insulated mug with a firmly attached carabiner handle and the A.T. logo on one side. Handle colors will vary among blue, red, and purple.

#913—\$14.50 (\$13.05)



This 16-ounce food-grade stainless-steel cup from Klean Kanteen is durable, versatile, and loves to go hiking deep into the backcountry. So, put down the plastic, BYOB, and pour a proppint!

#813—\$18.50 (\$16.65)



Especially handcrafted for us by Emerson Creek Pottery, within 30 minutes of the Trail in central Virginia.

#848—\$21.00 (\$18.90)

Trail Scene Mug

Hand-painted Trail-scene mug created by avid Emerson Creek Pottery hiker/artist Melinda Schissler.

#915—\$32.45 (\$29.21)

Crazy Cat Lady's Happy Hiker Mug. From the hands of a four-time thru-hiker, for other happy hikers of the world. It features the A.T. symbol on the back and hiking-boot tracks inside. Handmade and -decorated in a Vermont cottage. The mug holds about 20 ounces.

#949—\$37.75 (\$33.98)



















EXPLORING THE APPALACHIAN TRAIL



Wildflowers of the Appalachian Trail

By Leonard M. Adkins, photography by Joe Cook & Monica Sheppard Third edition of the most detailed guide to the Trail's iconic wildflowers, with the close-up images you won't find elsewhere. Now in a 7-inch-square format.

#521—\$16.95 (\$15.26)



Benton MacKaye: Conservationist, Planner, and Creator of the Appalachian Trail

by Larry Anderson

Those who *think* they know what planner/forester MacKaye had in mind in 1921, when he proposed "an Appalachian trail," and in 1925, when he founded the Appalachian Trail Conference, need to read this only biography of the man who went on to help found The Wilderness Society.

#526PB—\$32.00 (\$28.80)



Katahdin:

A Guide to Baxter State Park & Katahdin

by Baxter State Park Authority

Seventh edition (2012) of 238-page guide, built on Steve Clark's six editions, with small map; includes a classic Myron Avery essay on "the greatest mountain."

#700—\$18.95 (\$17.06)




Underfoot: A Geologic Guide to the

Appalachian Trail

by V. Collins Chew

A hiker's tour of geologic features, with background on how the Appalachians developed over billions of years the only guide of its kind.

#518—\$12.95 (\$11.66)



A Grip on the Mane of Life:

An Authorized Biography of Earl V. Shaffer

by David Donaldson and Maurice J. Forrester

Donaldson finished Shaffer's 1998 trek with him, spent years researching his friend's life, and then teamed with former ATC board member and trails activist Forrester to produce this first full look at the thru-hiking pioneer's long life of varied interests.

#512—\$16.00 (\$14.40)



The Appalachian Trail: An American Legacy

Sam Henegar's new documentary and tribute to A.T. volunteers not only captures today's footpath but also presents rarely seen ATC archival film clips of the Trail's founders, especially digitized for this five-year project, including one of Benton MacKaye's last interviews.

#543-DVD—\$26.99 (\$24.29)



Grandma Gatewood's Walk

by Ben Montgomery

Emma "Grandma" Gatewood made a media stir in the 1950s during and after her first (of three) solo thru-hike of the A.T., but little was widely known of her beyond the Keds, the laundry bag, and the grit. Reporter Ben Montgomery tells the fuller story.

#246—\$17.99 (\$16.19)



Trail Magic:

The Grandma Gatewood Story (DVD)

Directed by Peter Huston and produced by Eden Valley Enterprises, this well-received 50-minute video tells Gatewood's story beyond that landmark first thru-hike of hers.

#835—\$27.00 (\$24.30)




Walkin' with the Ghost Whisperers:

Lore and Legends of the Appalachian Trail

by J.R. "Model-T" Tate

Places along the Trail that remind us of where real things happened to real people. (Okay, some are supernatural.) This 400-page volume includes scores of stories spanning U.S. history the way the A.T. spans the eastern mountains.

#545—\$16.95 (\$15.26)



The Appalachian Trail: An Aerial View

by Mark Warner

This 128-page, 11½" x 9½" book is the product of five years of the nature-photographer author's flying above the A.T. in a restored Piper Cub airplane. The bird's-eye views of both the "green tunnel" and the summits are full of surprises!

#537—\$35.00 (\$31.50)



Appalachian Trail Wildlife

This 12-panel, laminated guide provides an introduction to familiar species found along the Trail: 31 mammals, 8 amphibians, 15 reptiles, and 92 birds that call the A.T. home.

#546—\$7.95 (\$7.16)



Set of Three Pocket Journals

Each pocket-sized notebook (the size of an index card) contains 48 acid-free pages for writing, sketching, your choice. The covers, with an A.T. diamond in the corner, feature hikercentric Jeremy Collins drawings.

#409—\$6.25 (\$5.63)

Walking-Stick Medallion

A tack-on brass shield for any wooden walking stick, available in the shape of the diamond Trail-marker. A similar medallion (#909) is available for 2,000-milers.

#908—\$5.99 (\$5.39)



The Appalachian Trail: Celebrating America's Hiking Trail

by Brian B. King.

Foreword by Bill Bryson.

The history of the Trail, publicly and behind the scenes, from conception through 2011, with more than 300 archival and contemporary photographs of the Trail's majesty and pioneers. This 336-page hardbound volume, about 10



inches square, comes with a folded copy of the strip map of the A.T. in a back pocket. Winner of a National Outdoor Book and other awards.

#567—\$50.00 (\$45.00)



The Appalachian Trail: Hiking the People's Path

An inspirational photographic tour of the Appalachian Trail through the eyes of photographer Bart Smith, the first person known to walk all eleven of the national scenic trails and now all the histroic trails as well. A hardcover in 7" x 5" format, The Appalachian Trail: Hiking the People's Path begins with a foreword by Ron Tipton, ATC's former chief executive, as a prelude to more than 170 spectacular images along the Trail from Springer to Katahdin. Not be be confused with the book at left!

#504—\$19.95 (\$17.96)

America's Great Hiking Trails

by Karen Berger. Photographs by Bart Smith. Foreword by Bill McKibben.

Triple Crowner Berger and photographer Smith, who has hiked them all, portray in words and images the grandeur of the A.T. and all 10 other national scenic trails. Each trail has a map and a chapter of history, highlights, and photographs in this 336-page hardbound volume, about 10 inches square.

#544—\$50.00 (\$45.00)



Great Hiking Trails of the World: 80 Trails, 75,000

Miles, 38 Countries, 6 Continents

by Karen Berger. Foreword by Bill McKibben. Celebrating the most important, popular, and diverse hiking trails in the world, this book invites you to take a walking tour through the planet's natural wonders. It groups trails by theme: pilgrimages, historic hikes, mountain hikes, wilderness trails, trails through diverse environments, and long-distance trails—a hiker's dream bucket list! **NEW**

#555—\$50.00 (\$45.00)



Pacific Crest Trail:

Exploring America's Wilderness Trail by Mark Larabee & Barney Scout Mann. Foreword by Cheryl Strayed.

Published with the Pacific Crest Trail Association in October 2016, this hardbound volume explores the 2,650-mile PCT through more than 250 contemporary images, previously unpublished archival photographs, and the insights of

two longtime writing devotees of the footpath that Cheryl Strayed brought into the consciousness of the nonhiking world. It, too, has a map tucked into a back pocket and is about 10 inches square.


#712—\$50.00 (\$45.00)

Civil War Battlefields: Walking the Trails of History

by David Gilbert

Only a few of the battlefields along the Appalachian Trail are among the 30 presented in this stunning volume, written by the designer (and resource for) ATC's book on civil War sites along the Trail (see page 4). Still, this is a book for those who like to do their walking in the bootsteps of history. The essays enable the reader to understand each battlefield from a strategic perspective and guide the reader on how best to tour the grounds on foot. With maps, rarely seen archival photos, and stunning contem-

#550—\$50.00 (\$45.00)



HELP CELEBRATE THE 50TH ANNIVERSARY OF THE NATIONAL TRAILS SYSTEM ACT!

We have a pin, a patch, and a special T-shirt—all limitededition offerings!

While supplies last, the pin is available (#946)
for \$6.99 (\$6.29) and the patch (#350 at right)

for \$5.99. The official commemorative T-shirt (#T089) is yours





WAYS TO ORDER

Internet: www.atctrailstore.org

Mail: Appalachian Trail Conservancy Dept. SD, P.O. Box 807 Harpers Ferry, WV 25425

Toll-free telephone: **(888) AT STORE (888) 287-8673**

Facsimile: (304) 724-8386

Visit our Harpers Ferry Visitors Center—open 9–5 every day except Thanksgiving, Christmas, and New Year's Day. Beat the shipping costs!

You can get a photocopied catalogue by calling toll-free to (888) AT STORE or sending an e-mail to sales@appalachiantrail.org.

We accept checks and major credit cards (American Express, Discover, MasterCard, and Visa). **If you pay by check, you can deduct 5% from the cost of the products.** Please do not send cash. We do not ship COD, and we cannot issue gift certificates. We collect sales tax on orders shipped to Connecticut, Maine, Massachusetts, North Carolina, Pennsylvania, Vermont, Virginia, and West Virginia. Other states can be added at any time by law.

SHIPPING & HANDLING

Regular Service (Phone & Mail Orders)

Two-day Service

\$7.75—**In addition to** \$1.50 "rush" fee **and** regular shipping charges

Overnight Service

\$17.00—**In addition to** the \$1.50 "rush" fee **and** regular shipping charges

Foreign Addresses: Actual costs will be added to your order.

The Web site calculates shipping based on weight and dimensions. Charges are subject to change as we try to break even with our ever-rising shipping costs.



MEMBERSHIPS

Prices inside () in this catalogue are prices for Appalachian Trail Conservancy members. You can join here and take advantage of the discounts now while supporting our conservation work!

IVEVV	neriewai	

Annual Memberships

□ \$50

\$45 for A.T. club members, persons 65 or older, and persons younger than 18. Those 18 to 30 can pay an amount equal to their age by going to appalachiantrail.org/join.

Life Membership

\$2,000

Did you know, individual memberships and contributions are the largest single source for the \$8 in private funds we need per mile every day to protect and enhance the A.T. experience? You can add a contribution below at the end of your order.

ORDERED BY:	
If charging your order, the "ordered by" name and address should be as they appear on	
vour credit-card statement.	

Name	needed.
	Name
Address	Address
City, State	City, State
ZIP Code	7IP Code
Daytime Telephone No. ()	
We use it only in case we have a question; the sales department does not give numbers out to anyone, and we don't telemarket, but membership sometimes does.	☐ This is a b
ATC Member No.	Should we e
The number above your name on your A.T. Journeys mailing label. If you recently joined and don't have your number yet, or are joining now, please write "new member."	Gift mes
ITEM # SIZE DESCRIPTION	
PAYMENT METHOD	Doving
PAYMENT METHOD Check or money order enclosed. (U.S. dollars drawn on a U.S. bank)	Paying
Check or money order enclosed. (U.S. dollars drawn on a U.S. bank)	Paying Cor

SHIP TO (if different from at left):

We ship orders of more than 2 pounds by FedEx Home or United Parcel Service, which need physical addresses—if you have a street address, please add it here in case it's needed.

needed.					
Name					
Address					
City, State					
ZIP Code					
☐ This is a busi	ness address.				
Is "ship to" addre Should we enclo Gift messago	ose a gift card?	?? ☐ Yes ☐ No ☐ Yes ☐ No			
(QUANTITY	PRICE EACH	TOTAL		
			Subtotal:		
Paying by o	heck? You can	deduct 5% for a new	v subtotal:		
+ Sales tax*: W.Va., Vt. & Pa., 6%; Va., 5.3%; Conn., 6.35%; Maine, 5.5%; Mass., 6.25%; N.C., 6.75%:					
+	Regular shippi		see above):		
			Add \$1.50):		
	Overnight (Ad	•	Add \$7.75):		
			see above):		

Order Total:

* If you have extra local sales tax, please add it.